# **INSIDE THIS ISSUE**

**PG. 2** 

PGA

**PG. 3** 

MMI

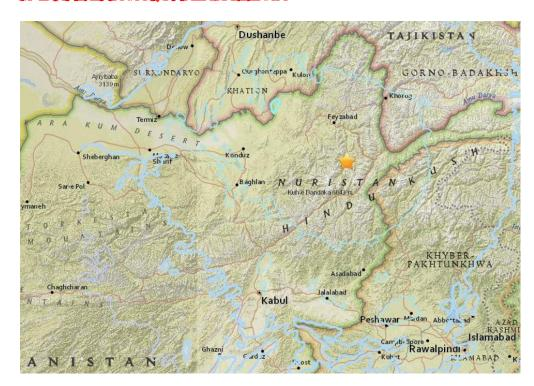
**PG. 4** 

**Effected Population** 

**PG. 5** 

Waveform

#### SPECIAL EARTHQUAKE BULLETIN



# Earthquake strikes the region

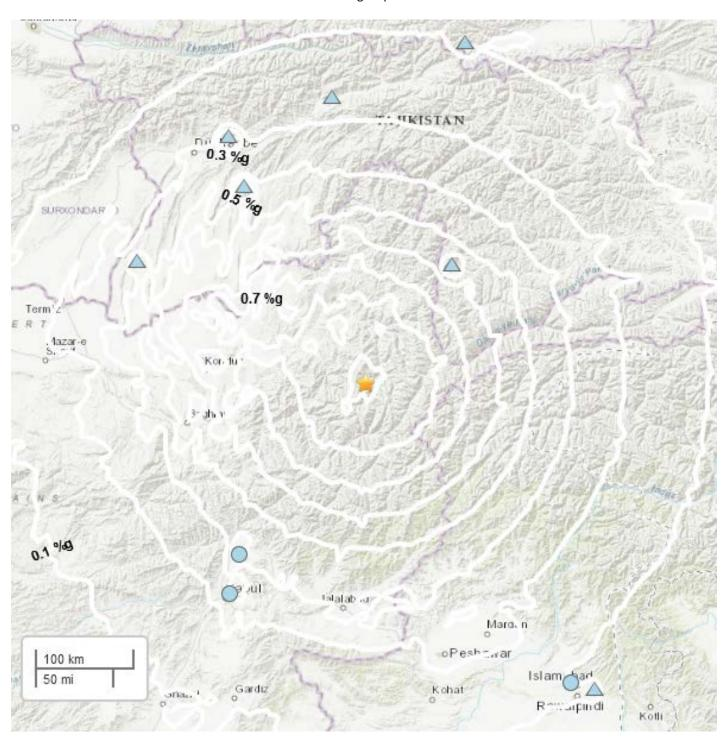
#### TWO SEISMIC EVENTS REGISTERED WITHIN A MONTH

An earthquake struck the region on 2<sup>nd</sup> February, 2019, at 12:04:34 (UTC). It had its epicenter at 42 km SSW of Jarm, Hindu Kush Region, Afghanistan (36.494°N 70.695°E). Affected countries include Pakistan, Tajikistan, Uzbekistan, and Afghanistan.

Rated at M 5.6, the event had a focal depth of 211.1 km.

### **PGA**

The isobars of PGA of the earthquake, at various surrounding geographical locations, has been shown in the following map:



## **MMI**

The intensity of the earthquake, in the surrounding area, has been shown in the following map:



PERCEIVED SHAKING	Not felt	Weak	Light	Moderate	Strong	Very strong	Severe	Violent	Extreme
POTENTIAL DAMAGE	none	none	none	Very light	Light	Moderate	Mod./Heavy	Heavy	Very Heavy
PEAK ACC.(%g)	<0.05	0.3	2.8	6.2	12	22	40	75	>139
PEAK VEL.(cm/s)	<0.02	0.1	1.4	4.7	9.6	20	41	86	>178
INSTRUMENTAL INTENSITY	-1	11-111	IV	V	VI	VII	VIII	IX	X+

## **Effected Population**

Following is a non-exhaustive list of the population and estimated intensity of selected effected cities:

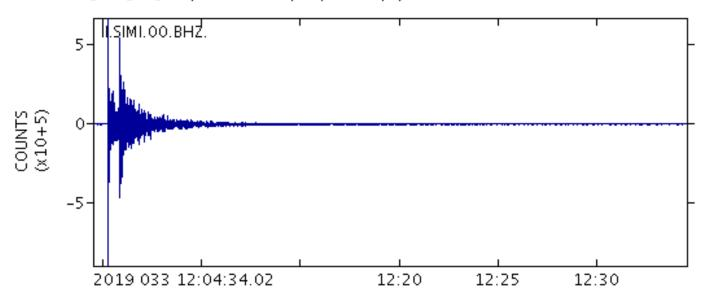
### Selected Cities Exposed

MMI	City	Population
ш	Darqad	0 k
III	Taloqan	64 k
III	Dasht-e Qal`ah	0 k
III	Dasht-e Archi	8 k
III	Yangi Qal`ah	7 k
III	Imam Sahib	10 k
III	Kabul	3,044 k
III	Islamabad	602 k
Ш	Peshawar	1,219 k
III	Dushanbe	679 k
II	Muzaffarabad	725 k

### Waveform

The waveform of the event, as recorded by seismographic network station at Simigani, Tajikistan (38.6585° N x 69.0083° E), has been produced below:

II\_SIMI\_00\_BHZ, 72000 samples, 40.0 sps, 2019-02-02T12:04:34.019



## Recent History

The event was preceded by an M 4.5 earthquake that occurred on 4<sup>th</sup> January, 2019, 10:11:20 (UTC), with the epicenter located at 25km N of Chitral, Pakistan (36.073°N 71.771°E). This event had a focal depth of 113.4 km.



P: +92 42 3521 8356 & +92 42 3521 3357

F: +92 42 3521 8356

Email: info@psce.org.pk URL: www.psce.org.pk

38 Block 1, Sector B-1 Township Lahore 54700, Pakistan